

India Meteorological Department (Ministry of Earth Sciences)

HOURLY UPDATE ON EXTREMELY SEVERE CYCLONIC STORM '**TAUKTAE**' OVER EASTCENTRAL & ADJOINING NORTHEAST ARABIAN SEA

BULLETIN NO. 06

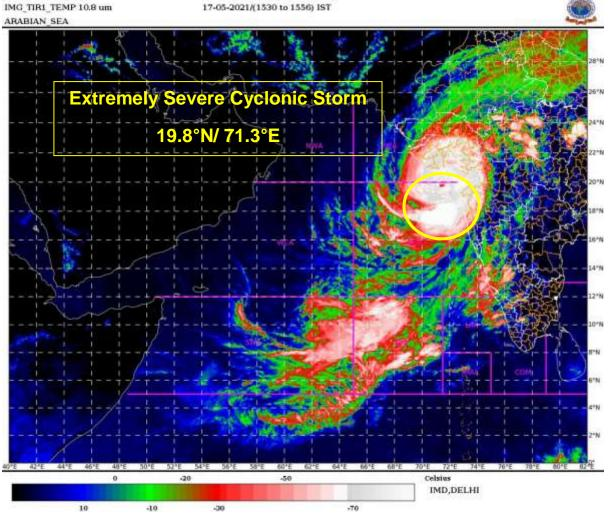
DATE: 17-05-2021

TIME OF ISSUE: 1630 HRS IST

DATE/TIME (IST) OF OBSERVATION	BASED ON 17-05-2021 (1530 HRS IST)
LOCATION LATITUDE/LONGITUDE	THE EXTREMELY SEVERE CYCLONIC STORM ' TAUKTAE ' LAY CENTRED AT 1530 HRS IST OF TODAY, THE 17TH MAY 2021 OVER EASTCENTRAL & ADJOINING NORTHEAST ARABIAN SEA, NEAR LAT.19.8°N AND LONG. 71.3°E ABOUT
	 180 KM WEST-NORTHWEST OF MUMBAI (MAHARASHTRA), 110 SOUTH-SOUTHEAST OF DIU
CURRENT INTENSITY NEAR CENTRE	175-185 KMPH GUSTING TO 205 KMPH
PAST MOVEMENT	EXTREMELY SEVERE CYCLONIC STORM ' TAUKTAE ' MOVED NEARLY NORTHWARDS WITH A SPEED OF 15 KMPH DURING PAST 06 HOURS
FORECAST MOVEMENT, INTENSITY AND LANDFALL	IT IS LIKELY TO MOVE NORTH-NORTHWESTWARDS AND CROSS GUJARAT COAST BETWEEN PORBANDAR & MAHUVA (BHAHVNAGAR DISTRICT) EAST OF DIU DURING THE NIGHT (2000- 2300 IST) OF 17 TH MAY WITH MAXIMUM SUSTAINED WIND SPEED OF 155-165 KMPH GUSTING TO 185 KMPH.
FORECAST RAINFALL	LIGHT TO MODERATE RAINFALL AT MOST PLACES WITH HEAVY TO VERY HEAVY FALLS AT A FEW PLACES AND EXTREMELY HEAVY FALLS AT ISOLATED PLACES VERY LIKELY OVER SAURASHTRA, DIU AND ADJOINING GUJARAT REGION ON 17 TH & HEAVY TO VERY HEAVY FALLS AT A FEW PLACES OVER GUJARAT REGION AND HEAVY TO VERY HEAVY FALLS AT ISOLATED PLACES OVER SAURASHTRA ON 18 TH MAY. ISOLATED HEAVY TO VERY HEAVY RAINFALL ALSO LIKELY OVER KUTCH DURING THE SAME PERIOD.
FORECAST WIND SPEED (KMPH)	GALE WIND SPEED REACHING 70-80 KMPH GUSTING TO 90 KMPH IS PREVAILING ALONG AND OFF SOUTH GUJARAT & DAMAN AND DIU COASTS. IT IS LIKELY TO INCREASE BECOMING GALE WINDS SPEED REACHING 155-165 KMPH GUSTING TO 185 KMPH ALONG & OFF GUJARAT COAST (AMRELI, BHAVNAGAR) JUNAGARH, GIR SOMNATH AND 120 -

	140 KMPH GUSTING TO 165 KMPH OVER BHARUCH, ANAND, SOUTH AHMEDABAD, BOTAD, 90 -100 KMPH GUSTING TO 120 KMPH OVER DEVBHOOMI DWARKA, JAMNAGAR, PORBANDAR, RAJKOT, MORBI, KHEDA DISTRICTS OF GUJARAT FROM TODAY EVENING TILL 18 TH EARLY MORNING. GALE WINDS SPEED REACHING 80-90 KMPH GUSTING TO 100 KMPH LIKELY TO
	PREVAIL ALONG & OFF DADRA, NAGAR HAVELI, DAMAN,
	VALSAD, NAVSARI, SURAT, SURENDRANAGAR, DISTRICTS FROM 17^{TH} EVENING TILL 18^{TH} MORNING.
FORECAST STORM SURGE	TIDAL WAVE ABOVE ASTRONOMICAL TIDE IS LIKELY TO INUNDATE COASTAL AREAS AS PER DETAILS BELOW: ABOUT 3 - 4 METER (M) OVER ANAND & AMRELI, GIR SOMNATH, DIU, BHAVNAGAR , 2-3 M OVER BHARUCH, SOUTHERN PARTS OF AHMEDABAD, 1-2 M OVER SURAT, NAVSARI, VALSAD, AND 0.5 – 1M OVER THE REMAINING COASTAL DISTRICTS OF GUJARAT DURING THE TIME OF LANDFALL.
REALISED WEATHER	HEAVY TO VERY HEAVY RAINFALL IS CONTINUING OVER NORTH KONKAN INCLUDING MUMBAI. IT WILL CONTINUE FOR NEXT 12 HRS,
COASTAL	RAINFALL REPORTED DURING 0830 TO 1430 HOURS IST OF
MAHARASHTRA	TODAY: MUMBAI (COLABA): 17.9 CM, SANTACRUZ: 16.9 CM, JUHU AIRPORT: 21.5 CM, RAM MANDIR: 17.2 CM, MIRA ROAD: 13.0 CM, ALIBAGH:9.9 CM AND DHANU:5.0 CM

SAT: INSAT-3D IMG IMG_TIR1_TEMP 10.8 um

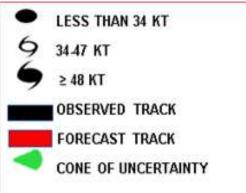


17-05-2021/(1000 to 1026) GMT

OBSERVED AND FORECAST TRACK ALONGWITH CONE OF UNCERTAINTY OF EXTREMELY SEVERE CYCLONIC STORM "TAUKTAE" OVER EASTCENTRAL ARABIAN SEA BASED ON 0600 UTC OF 17TH MAY, 2021

7	Hyderabad 19/	Jodhpur 06,20KT,D Jodhpur Jodhpur 06,20KT,D Jodhpur Jodhpur Varanasi Patna
James -	Karachi 18/18,40KDCS 18/06,50KT SCS Rekot	Ahmedapad Bhopal INDIA Rapp
NWA	18/00;60KT,SCS 17/18,85KT,VSCS 17/12,90KT,ESCS 17/06,100KT,ESCS	Sura Nagpu Bhilai Bhilai
	17/00,100KT,ESCS 17/00,100KT,ESCS 16/18,85KT,VSCS 16/12,75KT,VSCS	Pune Hyderabad Kolhabur Svijayawada
	16/06,70KT,VSCS 15/18,60KT,SCS 15/06,45KT,CS	16/00,65KT,VSCS WCB 15/12,55KT,SBengsjung Chennal
	14/18,35KT,CS 14/06,25KT,D	15/00,40KT,CS 14/12,30K DDCoimbatore 14/03,25KT/Doch LAK
	SEA	SRILANKA SWB

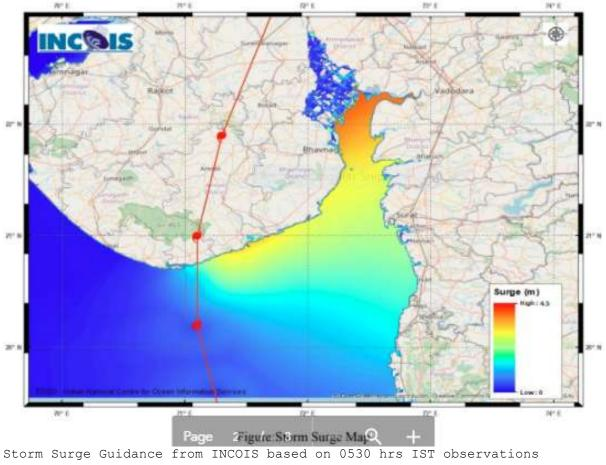
DATE/TIME IN UTC IST=UTC + 0530 L: LOW PRESSURE AREA WML: WELL MARKED LOW PRESSURE AREA D: DEPRESSION (17-27 KT) DD: DEEP DEPRESSION (28-33 KT) CS: CYCLONIC STORM (34-47 KT) SCS: SEVERE CYCLONIC STORM (48-63KT) VSCS: VERY SEVERE CYCLONIC STORM (64-89 KT) ESCS: EXTREMELY SEVERE CYCLONIC STORM (90-119 KT) SuCS: SUPER CYCLONIC STORM (≥ 120 KT)



OBSERVED AND FORECAST TRACK ALONGWITH CONE OF UNCERTAINTY OF EXTREMELY SEVERE CYCLONIC STORM "TAUKTAE" OVER EASTCENTRAL ARABIAN SEA BASED ON 0600 UTC OF 17TH MAY, 2021

5	MARCE-	Jaipur Agra Lucknov
- la	Hyderabad	19/06,20KT,D Kanpur V
man at	18/18,40KT,CS	Bhopal INDIA
NWA	18/06,50 SC Store	VAIImetianad
NUC.	18/00,60KT,SCS	Sur Nagpur Bhilai 18 85hT,VSCS Nashik
I.	17/12,90KT,ESCS 17/06,100KT,ESCS	nulai eune
	17/00,100KT,ESCS 16/18,85KT,VSCS	Kolhabur 16/12/75KT,VSCS
abijar Sea	16/06,70KT,VSCS	
	15/18,60KT,SCS	15/12,55KT,SCBengalury Chennai
	15/06,45KT,CS 14/18,35KT,CS	15/00,40KT.CS
	14/06,25KT,D	14/12,30KT,50C cimbatore
WA	SEA	LAK
DATE/TIME IN UTC IST=UTC + 0530 L: LOW PRESSURE AREA WML: WELL MARKED LOW D: DEPRESSION (17-27 KT) DD: DEEP DEPRESSION (28 CS: CYCLONIC STORM (34-4 SCS: SEVERE CYCLONIC S VSCS: VERY SEVERE CYCLO	-33 KT) 17 KT) TORM (48-63KT)	 LESS THAN 34 KT 34.47 KT ≥ 48 KT OBSERVED TRACK FORECAST TRACK CONE OF UNCERTAINTY AREA OF MAXIMUM SUSTAINED WIND SPEED: 28.33 KT (52.61 KMPH) 24.40 KT (52.64 KMPH)
	CYCLONIC STORM (90-119 KT)	34.49 KT (62.91 KMPH) 50.63 KT (92.117 KMPH) ≥ 64 KT (≥118 KMPH)

IMPACT OVER THE SEA				
28-33 (52-61)	Very rough seas	Total suspension of fishing operations		
34-49 (62-91)	High to very high seas	Total suspension of fishing operations		
50-63 (92-117)	Very high seas	Total suspension of fishing operations		
≥ 64 (≥118)	Phenomenal	Total suspension of fishing operations		

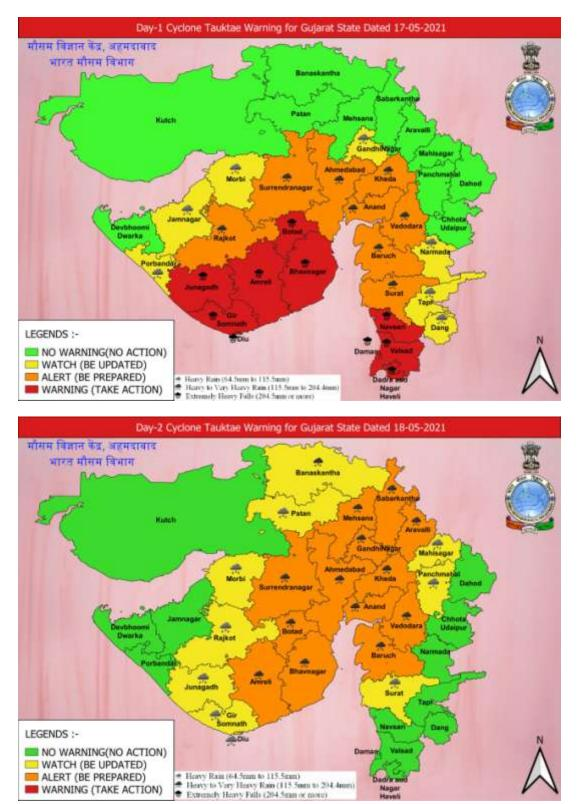


STORM SURGE HEIGHT INFORMATION:

Open with 👻

* The below listed surge heights are over and above ast the surge height are over and above ast

MANDAL/TALUK	DISTRICT	STATE / UNION TERRITORY	NEAREST PLACE OF HABITATION	STORM SURGE (m)	EXPECTED INUNDATION EXTENT (km)
Khambhat	Anand	Gujarat	Mitli	3.0-4.5	Upto 9.15
Bhavnagar	Bhavnagar	Gujarat	Narbad	3.0-4.2	Upto 2.90
Rajula	Amreli	Gujarat	Patva	2.1-3.8	Upto 1.08
Mundra	Bhavnagar	Gujarat	Vadgam	3.5-3.7	Upto 1.36
Jafarabad	Amreli	Gujarat	Rohisa	1.9-3.5	Upto 0.23
Vagra	Bharuch	Gujarat	Harinagar	1.8-3.4	Upto 0.88
Mahuva	Bhavnagar	Gujarat	Gadhada	1.6-3.3	Upto 0.31
Talaja	Bhavnagar	Gujarat	Talaja	1.6-3.2	Upto 0.39
Bharuch	Bharuch	Gujarat	Kasvá	1.9-3	Upto 0.19
Hansot Mahal	Bharuch	Gujarat	Kantiyajal	1.7-3	Upto 4.41
Olpad	Surat	Gujarat	Vansva	2.1.2.7	Upto 1.16
Una	Junagadh	Gujarat	Una	0.8-2.7	Upto 0.56
Hazira	Surat	Gujarat	Hajira Ina (ina)	1.8-2.6	Upto 1.33
Chorasi	Surat	Gujarat	Bhimpor	0.8-2.5	Upto 2.31
Navsari	Navsari	Gujarat	Borsi	1.5-2.4	Upto 0.64
Gandevi	Navsari	Gujarat	Mendhar	1.9-2.1	Upto 1.26
Valsad	Valsad	Gujarat	Malvan	1.6-2.1	Upto 0.51
Daman	Daman	Daman and Diu	Daman	1.4-1.8	Upto 0.12
Umargam	Valsad	Gujarat	Umargam	1.6-1.7	Upto 0.21
Dahanu	Palghar	Maharashtra	Narpad	0.7-1.5	Upto 1.05
Palghar	Palghar	Maharashtra	Akkarpatti	0.5-1.2	Upto 0.75
Diu	Diu	Daman and Diu	Diu	0.9-1.1	Upto 0.32
Vasai	Palghar	Maharashtra	Jalsar	0.6-1.1	Upto 1.13
Wada	Thane	Maharashtra	Juchandra	1_1-1_1	Upto 0.21
Borsad	Anand	Gujarat	Tithor	1.4-1.5	Upto 0.52
Alibag	Raigath	Maharashtra	Ranjankhar Davali	0.3-0.9	Upto 1.90
Bombay	Mumbai City	Maharashtra	Greater Bombay	0.7-0.9	Nil
Kodinar	Gir Somnath	Gujarat	Chhara	0.4-0.8	Upto 0.32
Panvel	Raigarh	Maharashtra	Gavhan	0.7-0.8	Upto 0.72
Uran	Raigath	Maharashtra	Jasai	0.7-0.8	Upto 2.40
Murud	Raigarh	Maharashtra	Borti	0.5-0.7	Upto 0.21
Dapoli	Ratnagiri	Maharashtra	Tadachakond	0.4-0.5	Upto 0.11
Mandangarh	Ratnugiri	Maharashtra	Danda	0.4-0.5	Nil



Nagar Haveli

ALERT (BE PREPARED) WARNING (TAKE ACTION)

Heavy rainfall Warning for Gujarat State for 17th and 18th May

Wind Warning for Gujarat State from 17th night to 18th May

